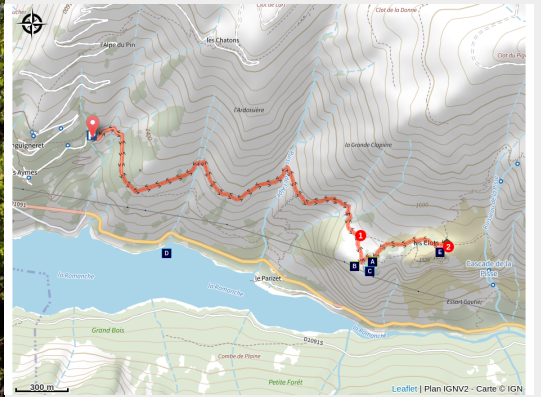


Lovitel lake and the Clots refuge

Parc national des Ecrins - Mizoën



Lac du Lovitel (Thierry Maillet - PNE)



A peaceful walk up to the small Lovitel lake and the Clots refuge on a lovely elevated footpath overhanging Chambon lake and Romanche.

"On a hard Autumn day, I hike towards Lovitel lake. The rain accompanies me. The small lake nestling in the curves of the lower mountain shelf seems to be sleeping. It is calm, magnificent and full of promise: in the summer months, you can see the Purple Loosestrife flowering here, you can hear the Common Midwife Toad "singing", you can see the Meije looming in the distance... Without a doubt : I have to come back !"

S. Durix, Park Ranger in Oisans

Useful information

Practice : By walk

Duration : 2 h 30

Length : 6.6 km

Trek ascent : 261 m

Difficulty : Easy

Type : Return trip

Themes : Flora, Geology, Lake and glacier

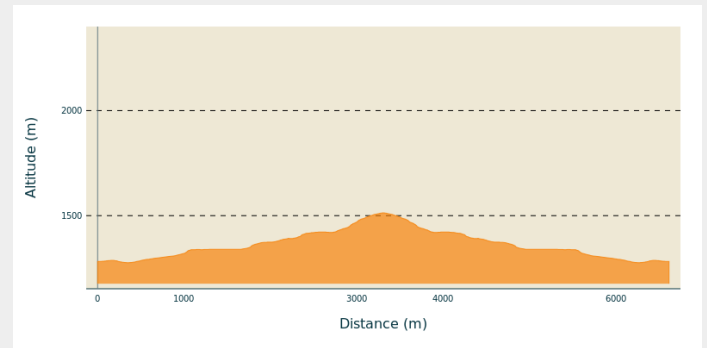
Trek

Departure : Mizoën

Arrival : Mizoën

Cities : 1. Mizoën

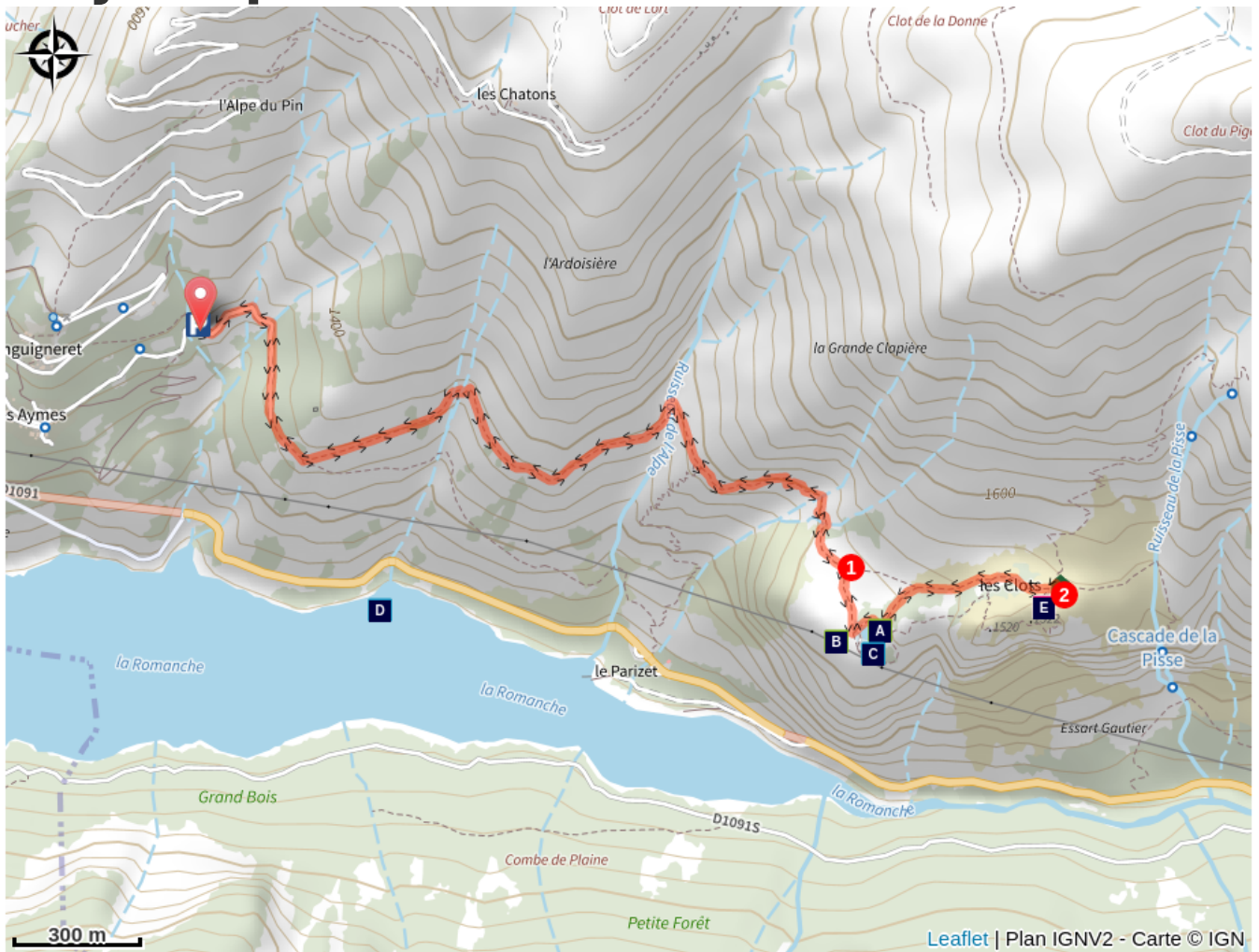
Altimetric profile








Min elevation 1277 m Max elevation 1514 m

From Aymes car park, continue along the track that changes little by little in to a footpath. A lovely crossing, elevated occasionally, on the shale slopes overhanging Chambon lake enabling you to easily reach Lovitel lake via a gentle hill. On the ledge, there is a 1st trail discovery signpost turn either left (faster) or right towards the lake (discovery trail) to reach Clots hamlet. The refuge that you will find here provides an agreeable place for a rest to regain your strength. before descending using the same itinerary.

On your path...



-  Common Midwife Toad (A)
-  Lovitel Lake (C)
-  Petrifying Fountain (E)

-  Purple Loosestrife (B)
-  Chambon Lake (D)

All useful information

Advices

Elevated footpath, sometimes very high up, keep a close eye on children.
Footpath totally inadvisable in the winter !

How to come ?

Access

From Bourg-d'Oisans, take the N91 towards Lautaret mountain pass. After the Chambon dam, turn left towards Mizoën, then right towards Singuigneret. After the tunnels, turn right until Aymes hamlet.

Advised parking

Parking des Aymes

Environmental sensitive areas

Along your trek, you will go through sensitive areas related to the presence of a specific species or environment. In these areas, an appropriate behaviour allows to contribute to their preservation. For detailed information, specific forms are accessible for each area.

Short-toed snake eagle

Sensitivity period: March, April, May, June, July, August, September

Contact: Parc National des Écrins
Julien Charron
julien.charron@ecrins-parcnational.fr

Nidification du Circaète-Jean-le-Blanc

Les pratiques qui peuvent avoir une interaction avec le Circaète-Jean-le-Blanc en période de nidification sont principalement les pratiques aériennes comme le vol libre ou le vol motorisé.

Merci d'essayer d'éviter la zone ou de rester à une distance minimale de 300m sol quand vous la survolez soit 1840m d'altitude !

Information desks

Oisans Park house

Rue Gambetta, 38520 Le Bourg d'Oisans
oisans@ecrins-parcnational.fr
Tel : 04 76 80 00 51
<http://www.ecrins-parcnational.fr/>



Source



Parc national des Ecrins

<https://www.ecrins-parcnational.fr>

On your path...



Common Midwife Toad (A)

In Spring, a short note emitted at regular intervals resonates around the lake. It is the mating season for this small terrestrial grey toad, mottled with black and brown; it is the male toad's song to attract the females. A peculiarity of this anuran is that the male uses his back legs to surround the string of ova laid by the female to fertilize them with a jet of semen mixed with urine. In this way he watches over the eggs for several weeks. When they are on the point of hatching, he goes to the water and frees the young frogspawn.

Attribution : Marc Corail - PNE



Purple Loosestrife (B)

During the whole summer, the Purple Loosestrife, with its beautiful purple spikes, sprinkles the small Lovitel lake with colour. Considered to be a weed to be destroyed, it does however hold a position among the most useful plants (plants with medicinal properties). Its astringent properties, among others, deem it to be a good remedy against colic in infants when teething. In the kitchen, its young shoots and the flesh of its stalks used to be consumed as a vegetable. The leaves could also be infused like tea.

Attribution : Cyril Coursier - PNE



Lovitel Lake (C)

In addition to being one of the rare wetlands at altitude on the highest part of the Romanche, Lovitel Lake unusually partially dries out during the summer and turns in to a marsh. In this way it becomes ideal for the development of amphibians who benefit from the absence of fish, their predators. Furthermore, the ecological quality of the environment is remarkable... Several species of great natural value are present at this site, notably the Adder's Tongue Fern and the Small Meadow Rue, both protected regionally.

Attribution : Cyril Coursier - PNE



Chambon Lake (D)

Chambon Lake is, like the one at Serre-Ponçon, an artificial lake created by the establishment of the dam. In April 1935, after six years of work, the site was first launched, progressively swallowing up the ancient villages of Chambon, Dauphin and Parizet. It was at this time the highest dam in Europe. A chapel was built near the dam in memory of the thirty workmen who lost their lives during its construction.

Attribution : Daniel Roche - PNE



Petrifying Fountain (E)

The water that crosses the Emparis plateau which is composed of permeable sedimentary rock, fills up with Calcium bicarbonate. When, lower down, it comes in to contact with the impermeable crystalline rock layer of the Hercynien granitic base, the water follows a fault plane established between two layers and finishes in an aerial waterfall. The dissolved carbonates are transformed into a soft rock called Tuff by their contact with the air which has accumulated there for millennium. This resurgence, or petrifying fountain, is one of the most beautiful in France.

Attribution : Cyril Coursier - PNE